

Driving archeological interpretation of geophysical data using 3D geomodelling

Paul Cupillard, Judith Sausse, Eva Despinoy, Thibault Fleury, Joseph Dogui, Raymond Éguin, Romain Baville, Louise Houbre

▶ To cite this version:

Paul Cupillard, Judith Sausse, Eva Despinoy, Thibault Fleury, Joseph Dogui, et al.. Driving archeological interpretation of geophysical data using 3D geomodelling. Inrap; UMR CITERES-LAT. Lire le sol en archéologie : pratiques de terrain et regards croisés / Reading the soil in archaeology: field practice and interdisciplinary perspectives, Nov 2023, Tours, France. , 2023, 10.34692/dhmx-5428 . hal-04438003

HAL Id: hal-04438003 https://inrap.hal.science/hal-04438003v1

Submitted on 5 Feb 2024

HAL is a multi-disciplinary open access archive for the deposit and dissemination of scientific research documents, whether they are published or not. The documents may come from teaching and research institutions in France or abroad, or from public or private research centers.

L'archive ouverte pluridisciplinaire **HAL**, est destinée au dépôt et à la diffusion de documents scientifiques de niveau recherche, publiés ou non, émanant des établissements d'enseignement et de recherche français ou étrangers, des laboratoires publics ou privés.



Distributed under a Creative Commons Attribution - NonCommercial - NoDerivatives 4.0 International License

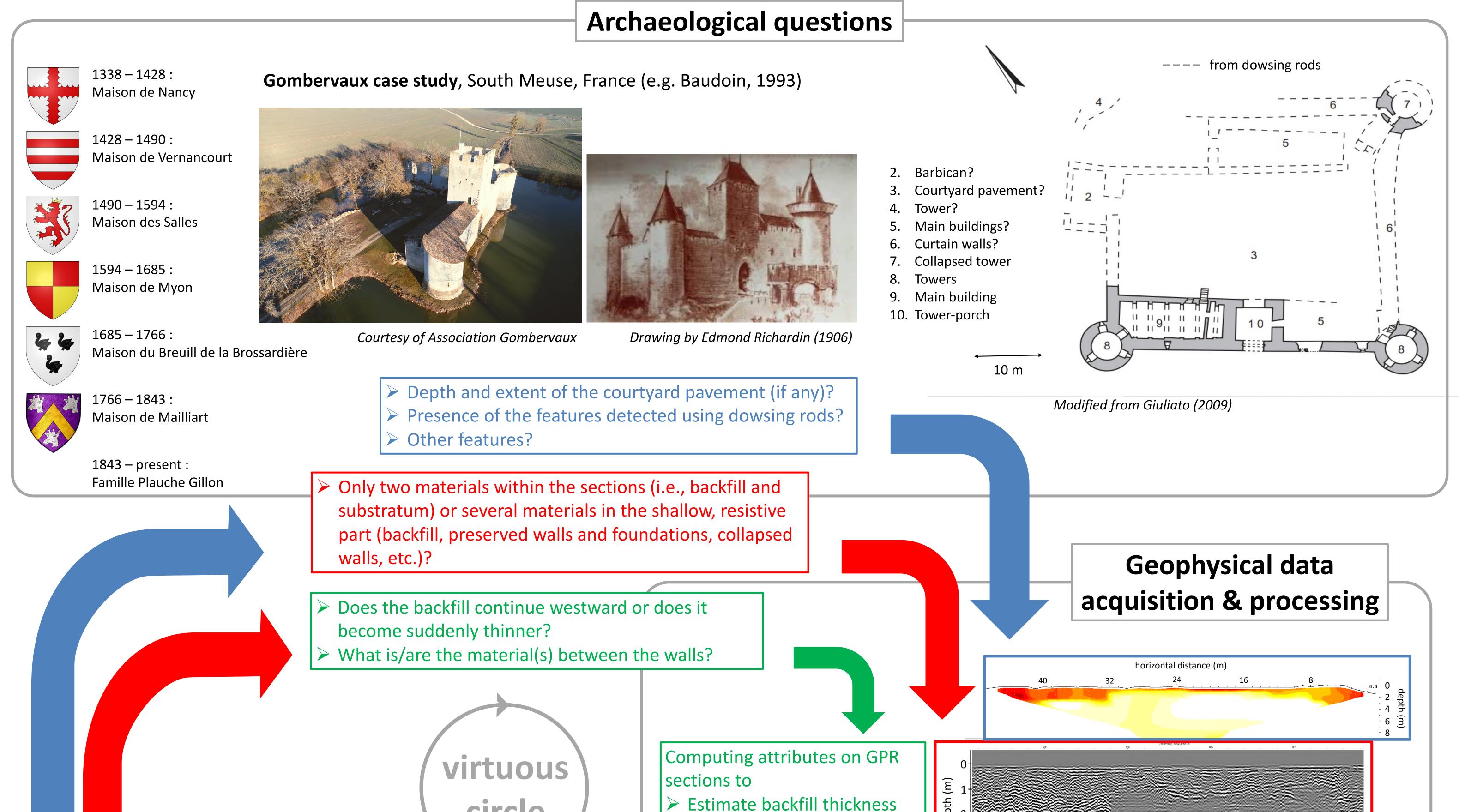
Driving archaeological interpretation of geophysical data using 3D geomodelling

Paul Cupillard, Judith Sausse, Eva Despinoy, Thibault Fleury, Joseph Dogui, Raymond Éguin, Romain Baville, Louise Houbre (**École Nationale Supérieure de Géologie**)

Introduction

Geophysical prospection methods make it possible for archaeologists to investigate sites in a non-destructive way. They provide images of physical properties of the underground over large areas. Interpretation of such images can reveal archaeological and sedimentological structures, which helps in better understanding a site and/or

estimating the potential of it prior to excavation. However, interpretation can be ambiguous due to i) the uncertainty derived from the imaging process, ii) the limited resolution of the obtained images and iii) the sparsity of the observations. In this work, we show how geomodelling tools can guide the interpretation of geophysical data.



circle

Clearly define lateral borders

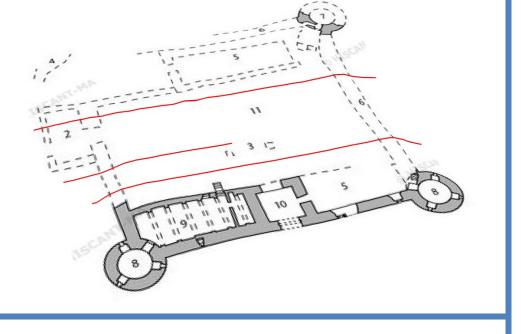


Geomodelling

Science is what we understand well enough to explain to a computer (D. Knuth).

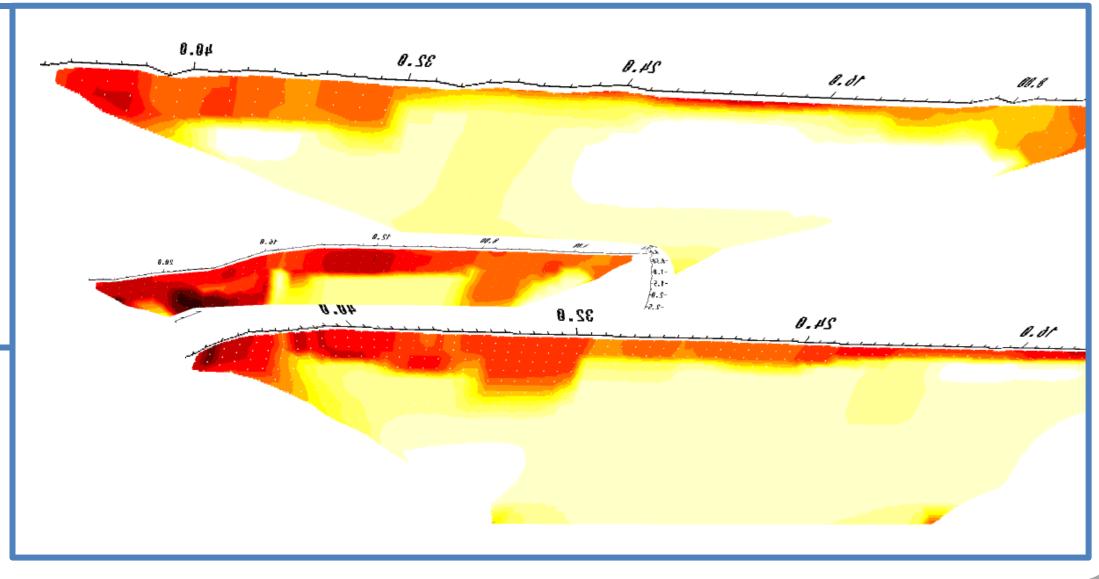
- Visualizing results within a single and consistent geographical system
- Recognition of both isolated and extended features
- Picking boundaries of these features
- Construction of interfaces and bodies
 - A single, sub-horizontal interface between the resistive and the conductive regions, or several sub-horizontal and sub-vertical interfaces?

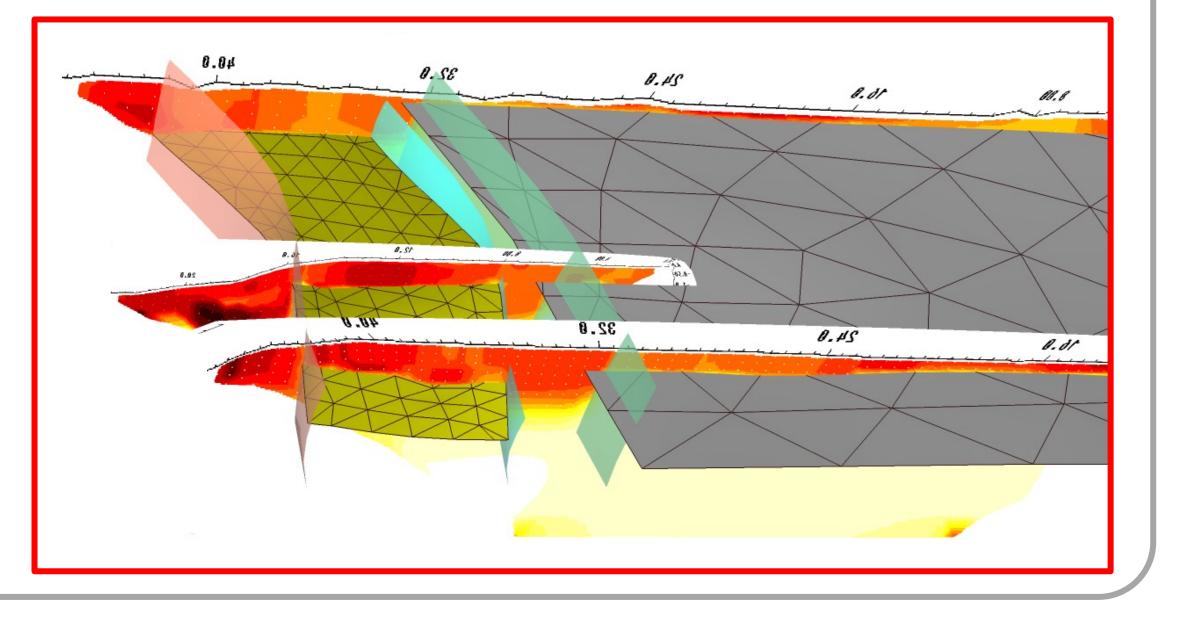
What is the topological relation between the interfaces (i.e., who is cutting who)?



Qualitative interpretation







Once [..] units are geometrically modelled, it is possible [...] to handle them in various ways (zoom, rotation, translation), to perform on them 3D spatial analysis such as volumetric calculus [...], to generate sections anywhere in the 3D model... (Losier et al., 2007)

Conclusion

In the past, geomodelling helped archaeological studies to analyze the earth the images, spatial consistency and extent of archaeological or geological bodies arise. topography (e.g., Verhoeven, 2017) and excavation units (e.g., Losier et al., 2007). In Most of all, new questions emerge, leading to a virtuous circle of more relevant the present work, we illustrated how geomodelling can also help in interpreting geophysical acquisitions and processing, and more precise and quantitative geophysical images. When building boundaries between heterogeneities identified on interpretation.



Baudoin, L. (1993). *Gombervaux, une forteresse au pays de Jeanne d'Arc : Entre l'Aigle et le Lys*. Chalaines, Association Gombervaux, ISBN 2-9507817-0-5. Giuliato, G. (2009). *Les maisons fortes à la fin du Moyen Âge*. Habitats princiers et seigneuriaux en Lorraine médiévale. PUN – Éditions Universitaires de Lorraine, pp. 217-252. Losier, L.-M., Pouliot, J., Fortin, M. (2007). *3D geometrical modeling of excavation units at the archaeological site of Tell 'Acharneh (Syria)*. Journal of Archaeological Science 34:272-288. Verhoeven, G. (2017). *Mesh is more—Using all geometric dimensions for the archaeological analysis and interpretative mapping of 3D surfaces*. Journal of Archaeological Method and Theory 24:999–1033.